Columbia River Basin Dreissenid Monitoring Forum

JUNE 2021 TIM COUNIHAN ROBYN DRAHEIM

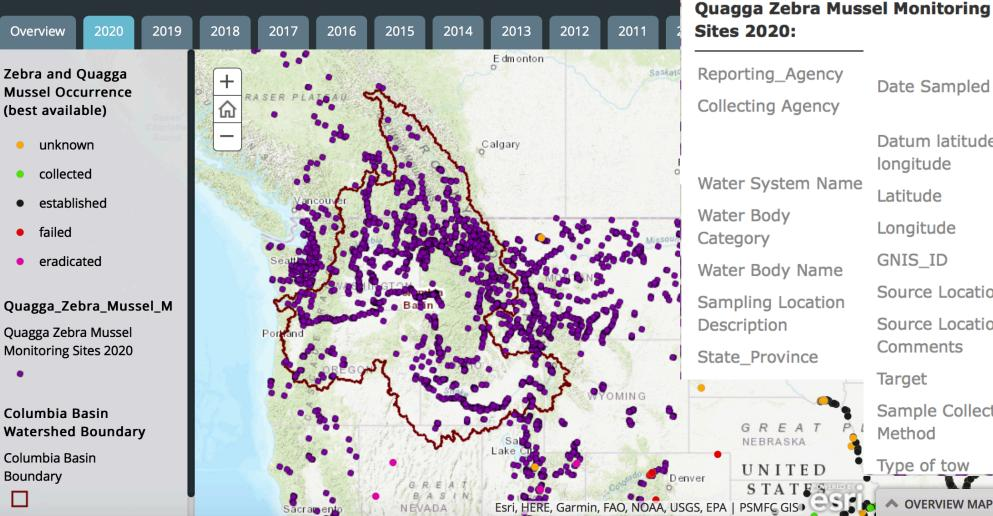
Agenda

- Introductions
- Research Priorities Workshop Primer
- 2020 Monitoring Map
- Monitoring Data as a Planning Tool
- Monitoring Updates:
 2020 results and 2021 plans
- Wrap Up
- Next Steps

Research Priorities Workshop Primer

Regional Mapping: https://www.westernais.org/monitoring

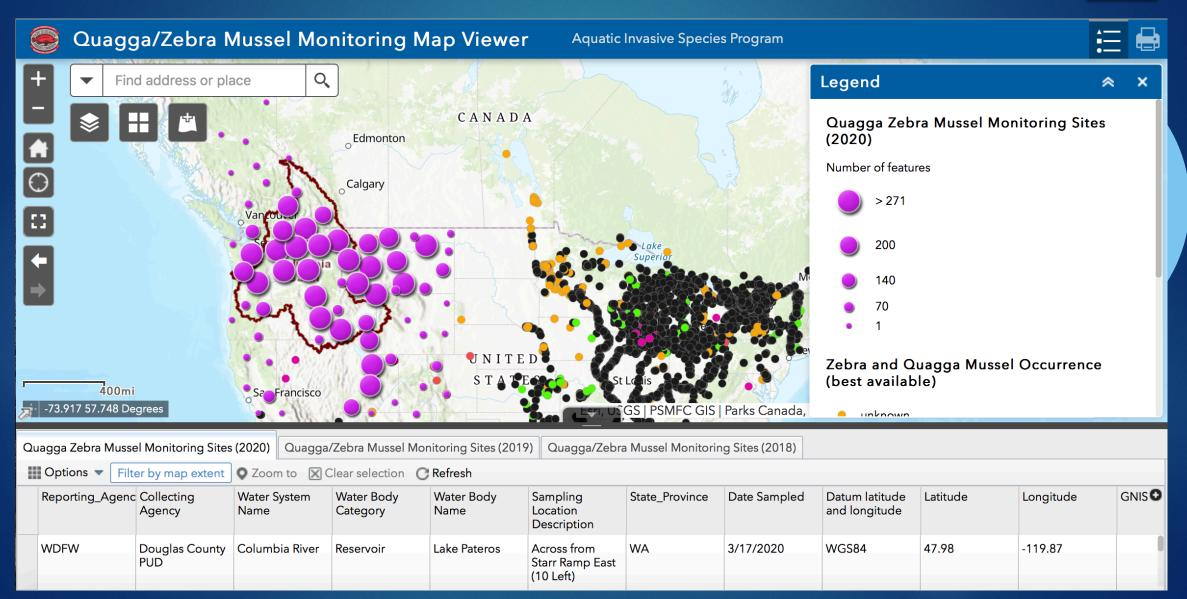
Zebra and Quagga Mussel Monitoring



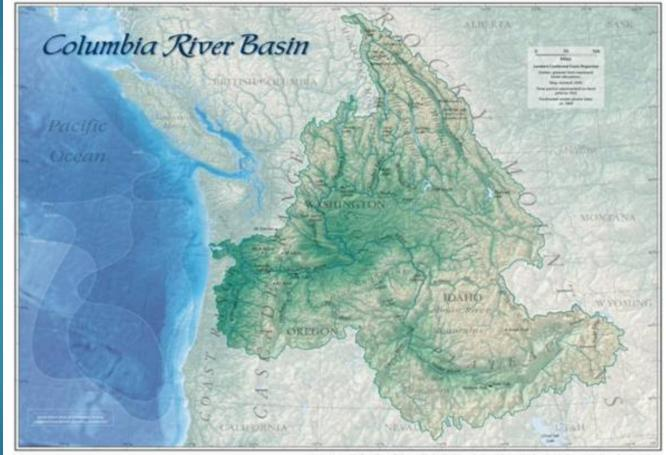
► X

► × **Date Sampled** 6/10/2020 12:18:00 AM Datum latitude and longitude 47.70 Latitude -116.84Longitude GNIS ID Source LocationID Source Location Comments Veliger Sample Collection Plankton Tow Method Horizontal Type of tow

Monitoring Data as Planning Tool:




Monitoring Updates: 2020 Results and 2021 Plans



Strategiel in the online Plane of Minnes ("A Transition of Minnes Western Form 100 France 10000 Researcher Volter Res



Wrap Up



Next Steps